# Many roads go to Ilbesheim



Achtung: Ilbesheim at the A63 between Alzey and Kirchheimbolanden - not Ilbesheim near Landau



### Ilbesheim - in the heart of Europe

## Road to Ilbesheim from north coming

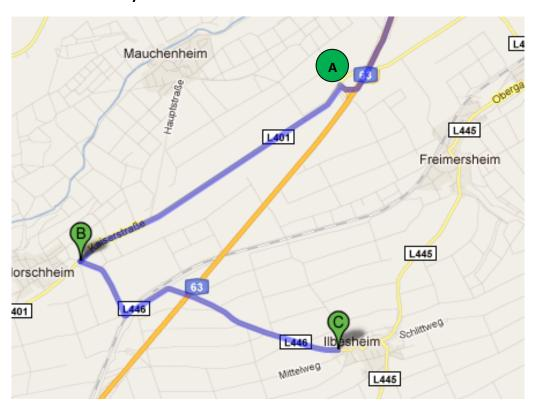
**GPS Koordinaten** 8° 04' 31" 49° 41' 27"

- from the netherlands, coming over the A61
- from the east A3 Frankfurt Airport A67 at Rüsselsheimer Kreuz follow A60 to Mainz
- from Switzerland, coming over the A61

- at Alzeyer Kreuz change to A 63
- at A63 direction Kaiserslautern to exit Freimersheim (at point A)
- after 200 m to the left L401 direction Kirchheimbolanden/ Mauchenheim



- follow the FAI signs:
- after 3,4 km bent to the left direction Ilbesheim (at point B)
- after 3km you receive Ilbesheim



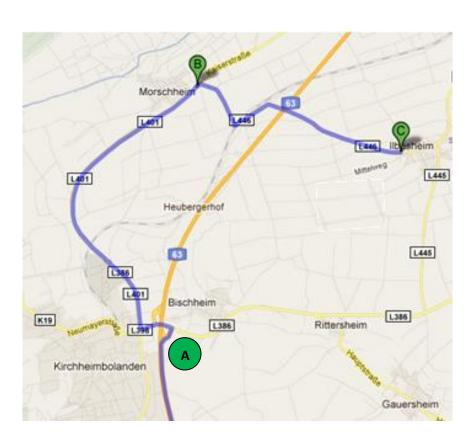
#### Road to Ilbesheim coming from West

**GPS Koordinaten** 8° 04' 31" 49° 41' 27"

- over A6 from Saarbrücken to Kaiserslautern
- at A63 direction Mainz to exit Kirchheimbolanden
- 300 m to the left and at Aral Gasstation to the right direction Alzey
- after 5 km bent to the right (at Point B) direction Ilbesheim 3km

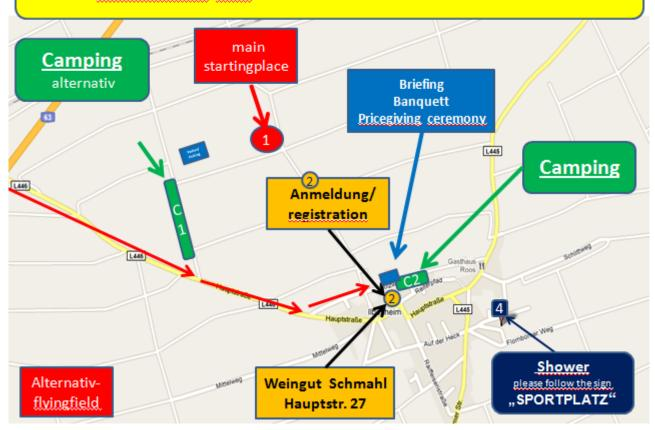


- follow the FAI signs
- and after passing some house and crossing the highway you reach Ilbesheim



**A.Nüttgens 08/2011** 

# Where to find in Ilbesheim?



- Camping alternativ
- Camping for tents, caravans, motorhomes
- Anmeldung/ Registration at vinary Schmahl, Hauptstr. 27
- Opening ceremony, Banquett and Prize giving in the hall of vinary Schmahl, Holzweg
- Showers at the football field follow the 'Sportplatz' sign
- 1 planned contest line/ Flying site

You can find the flying site by following this sign

